

# Road Running Technical Council USA Track & Field Measurement Certificate



| Name of the course Mushroom Cap Half Marathon - 2022 Distance 21.0975 km  |
|---|
| Location (state) PA (city) Kennett Square   |
| Type of course: Road Race   |
| Measuring Methods: Bicycle  |
| Measured By Matt Slocum, 199 N. Fullerton Ave., Montclair, NJ 07042, 323.574.2426, precisioncoursedesign@gmail.co |
| Race Contact Karen DiMascola, karen@runksqmushroomcap.com, 484-667-6409   |
| Date(s) when course measured: 10/08/2022  |
| Number of measurements of entire course: 2 Course Configuration: Complex of loops                                 |
| Elevation (meters above sea level) Start 89.00 Finish 92.00 Lowest 86.00 Highest 134.00                           |
| Straight line distance between start and finish 74m Drop -0.14 m/km Separation 0.35 %                             |
| Type of surface: Paved <u>87 %</u> Dirt <u>0 %</u> Gravel <u>13 %</u> Grass <u>0 %</u> Track <u>0 %</u>           |
| Effective date of certification: October 18, 2022 Certification code: PA22023NP                                   |
| Note to Race Director: Use this Certification Code  |
| in all public announcements relating to your race.  |

# Be It Officially Noted That

Based on examination of data provided by the above named measurer, the course described above and in the map attached is hereby certified as reasonably accurate in measurement according to the standards adopted by the Road Running Technical Council. If any changes are made to the course, this certification becomes void, and the course must then be recertified.

**Verification of Course ---** In the event a National Open Record is set on the course, or at the discretion of USA Track & Field, a verification measurement may be required to be performed by a member of the Road Running Technical Council. If such a remeasurement shows the course to be short, then all pending records will be rejected and the course certification will be cancelled.

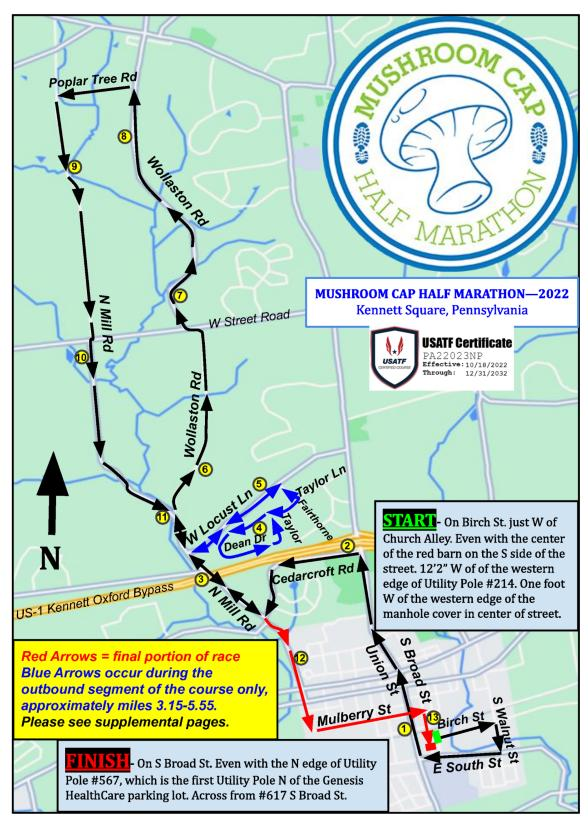
This certification expires on December 31 of the year: 2032

AS NATIONALLY CERTIFIED BY:

Nathan Porch - USATF/RRTC Certifier - 1309 Park Ave, Ste 4R, Baltimore MD 21217

(856) 803-7678 - Nathanporch@gmail.com

Date: October 19, 2022

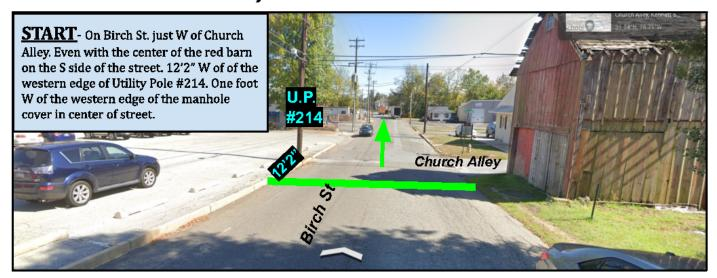


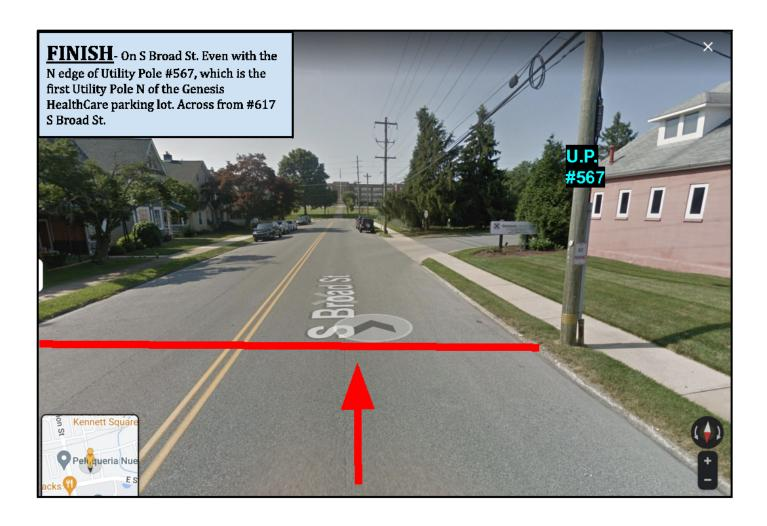
Measured by Matthew Slocum | 8 October 2022 | precisioncoursedesign@gmail.com *This course was measured using the full width of the road and the shortest possible route.* 

## **MUSHROOM CAP HALF MARATHON—2022**

Kennett Square, PA

## Start/Finish Detail Photos





#### MUSHROOM CAP HALF MARATHON—2022

#### Kennett Square, PA

#### **Intermediate Splits and Course Details**

Course Description: Start running E on Birch St. R on S Walnut St. R on E South St. R on S Union St. L on Cedarcroft Rd. R on N Mill Rd. R on W Locust Ln. R on Fairthorne Dr. R on Taylor Ln then R on Dean Dr. Follow Dean Dr counterclockwise then R on Dean Dr. and L on Taylor Ln. L on Fairthorne. L on W Locust Ln. R on N Mill Rd. then bear R to continue on Wollaston Rd. (heading N). L at W Street Rd. then immediate R to continue N on Wollaston. L on Poplar Tree Rd. L on N Mill Rd. R on W Street Rd. then immediate L to continue S on N Mill Rd. Bear R after the one-lane bridge crossing to continue S on N Mill Rd. L on W Mulberry St. R on S Broad St. to the Finish.

<u>START</u>- On Birch St. just W of Church Alley. Even with the center of the red barn on the S side of the street. 12 feet 2 inches W of the western edge of Utility Pole (U.P.) #214. One foot W of the western edge of the manhole cover in the center of street.

Mile 1- Even with the front door of #421 S Union St. (on the E side of the street).

<u>Mile 2</u>- On Cedarcroft Rd. just after (W of) the left turn onto Cedarcroft. 22 feet E of the second U.P. after (W of) the turn onto Cedarcroft.

<u>Mile 3-</u> On North Mill Rd. underneath the northern of the two freeway overpasses for US-1/Kennett Oxford Bypass. Even with the first cement column on the left (W) side of the road

Mile 4- At the easternmost edge of the driveway for #405 Dean Dr.

Mile 5- 19 feet W of the mailbox for #400 W Locust Ln.

Mile 6- On Wollaston Rd. just after (N of) the transition from pavement to gravel. 14 feet N of U.P.

#93017, which is the first U.P. after (N of) the transitional to gravel. N of #621 Wollaston Rd

Mile 7- On Wollaston Rd. in the driveway for Breakthrough Equestrian Farm. Just N of mailbox 706B

<u>Mile 8</u>- On Wollaston Rd. 34 feet before (S of) the southern edge of the brick house on the E side of the street at the top of the hill across from house # 779 Wollaston (yellow house).

 $\underline{\text{Mile 9}}$ - On N Mill Rd. 70 feet N of the transition from paved road to gravel. 47 feet S of U.P. #23315 which is next to the mailbox for 831 N Mill Rd.

<u>Mile 10</u>- On N Mill Rd. 287 feet S of the stop sign at the southern intersection of N Mill Rd and W Street Rd.

Mile 11- On N Mill Rd. 10 feet S of U.P. #3699, which is the first U.P. N of the one-lane wooden bridge.

 $\underline{\text{Mile }12}\text{-}$  On N Mill Rd. in the intersection with W Sickle St. Near the NW corner of the intersection 13 feet before (N of) U.P. #451 / 306-7

Mile 13- At the SW corner of the intersection of S Broad St. and Cedar St. (This is N of the intersection of Broad and E Cedar St.)

**FINISH-** On S Broad St. Even with the N edge of Utility Pole #567, which is the first Utility Pole N of the Genesis HealthCare parking lot. Across from #617 S Broad St.