

Road Running Technical Council USA Track & Field Measurement Certificate



Name of the course Snyder Shriners 5K	Distance 5 km
Location (state) <u>IL</u>	(city) Bloomington
Type of course: Road Race	
Measuring Methods: Bicycle	
Measured By Eric Arndt - 3909 Rockledge Rd - Bloomingt	on, IL 61705 - (309) 838-9468 - earnd193@yahoo.com
Race Contact NA	
Date(s) when course measured: 04/04/2023	
Number of measurements of entire course: 2 Course C	Configuration: keyhole (out/loop/back)
Elevation (meters above sea level) Start 256.03 Finish	256.03 Lowest 252.07 Highest 256.03
Straight line distance between start and finish 0 m	Drop <u>0.00</u> m/km Separation <u>0.00</u> %
Type of surface: Paved 100 % Dirt 0 % Gravel 0	<u>) %</u> Grass <u>0 %</u> Track <u>0 %</u>
Effective date of certification: April 25, 2023	Certification code: IL23002NM
	Note to Race Director: Use this Certification Code
	in all public announcements relating to your race.

Be It Officially Noted That

Based on examination of data provided by the above named measurer, the course described above and in the map attached is hereby certified as reasonably accurate in measurement according to the standards adopted by the Road Running Technical Council. If any changes are made to the course, this certification becomes void, and the course must then be recertified.

Verification of Course --- In the event a National Open Record is set on the course, or at the discretion of USA Track & Field, a verification measurement may be required to be performed by a member of the Road Running Technical Council. If such a remeasurement shows the course to be short, then all pending records will be rejected and the course certification will be cancelled.

This certification expires on December 31 of the year: | 2033

AS NATIONALLY CERTIFIED BY:

___ Date: <u>May 1, 2023</u>


Neyl Marquez - USATF/RRTC Certifier - 7925 W Palos Ave, Palos Park IL 60464 (312) 933-3796 - neylamj@gmail.com

SNYDER SHRINERS 5K Bloomington, IL

road and the Shortest Possible Route (SPR) Eric Arndt (Eric@ItsRaceTime.com) Measured on April 4, 2023 by This course measured using the full width of the

CLOUD

VALE





exactly in the center of the 4th stall, and the end of the stall furthest East. Corner of the lot (Stall #1), and moving South to the 4th stall. The Mag Nail is found building. There are two lots on the east side of the building, the Start/Finish is in the Start/Finish: Mag Nail In the parking lot on the East side of the Snyder Insurance The Start/Finish line Mag Nail can be found by starting in the parking stall in the NW lot further to the East that sits at an angle relative to the Snyder Insurance Building.

Mile 1: Latitude/Longitude: 40.46986, -88.97224

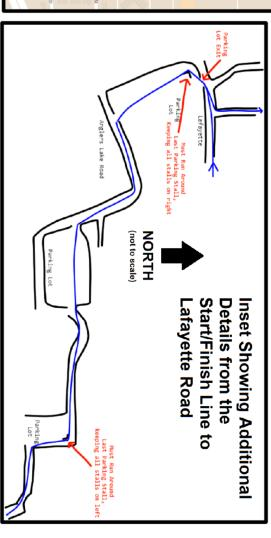
MCGREGOR

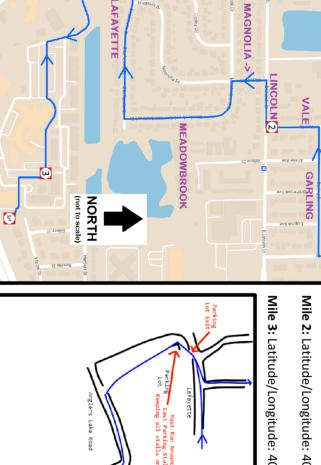
OWENS

HASTINGS

Mile 2: Latitude/Longitude: 40.46669, -88.96776

Mile 3: Latitude/Longitude: 40.46169, -88.96627





LAFAYETTE