	Road Running Technical Council	
<b>\</b> ★ <i>}</i>	<b>USA Track &amp; Field</b>	
USATF	Measurement Certificate	



Name of the course Elitefeats Half Marathon @ Flushing Meadows Coloman Park 1.0975km

Location (state) <u>NY</u>	(city) Queens		
Type of course: Road Race			
Measuring Methods: Bike			
Measured By Gary Westerfield, 350 Old Willets Path, Smith	town, NY 11787 631-834-9340		
Race Contact Brendan Dagan, 170 Wood Road, Centereach	NY 11720 207-209-0620 brendan@elitefeats.com		
Date(s) when course measured: 03/23/2021			
Number of measurements of entire course: <u>2</u> Course Configuration: <u>keyhole</u>			
Elevation (meters above sea level) Start 6.7m Finish 6.7m Lowest 0.9m Highest 9.1m			
Straight line distance between start and finish 205m	Drop <u>0</u> m/km Separation <u>0.97 %</u>		
Type of surface: Paved <u>100 %</u> Dirt <u>0</u> % Gravel <u>0</u>	<u>%</u> Grass <u>0 %</u> Track <u>0 %</u>		
Effective date of certification: March 30, 2021	Certification code: <u>NY21005DNB</u>		
	Note to Race Director: Use this Certification Code n all public announcements relating to your race.		

# **Be It Officially Noted That**

Based on examination of data provided by the above named measurer, the course described above and in the map attached is hereby certified as reasonably accurate in measurement according to the standards adopted by the Road Running Technical Council. If any changes are made to the course, this certification becomes void, and the course must then be recertified.

*Verification of Course ---* In the event a National Open Record is set on the course, or at the discretion of USA Track & Field, a verification measurement may be required to be performed by a member of the Road Running Technical Council. If such a remeasurement shows the course to be short, then all pending records will be rejected and the course certification will be cancelled.

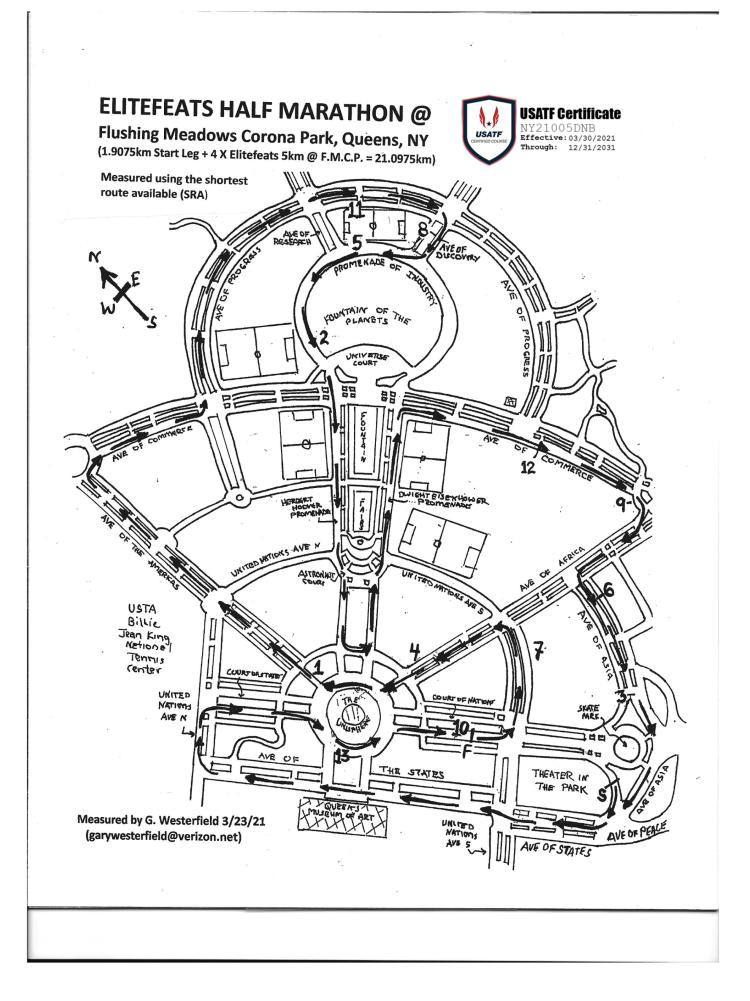
This certification expires on December 31 of the year:

2031

### AS NATIONALLY CERTIFIED BY:

Date: March 31, 2021

Diana Bean - USATF/RRTC Certifier - 180 W. Lake Road, Brackney PA 18812 (607) 240-9858 - dbean0120@gmail.com



## **ELITEFEATS Half Marathon (21.0975km)**

Flushing Meadows Corona Park, Queens, NY

Measured by G. Westerfield 3/23/21

garywesterfield@verizon.net

**Course Narrative:** Measured using the shortest route available (SRA)

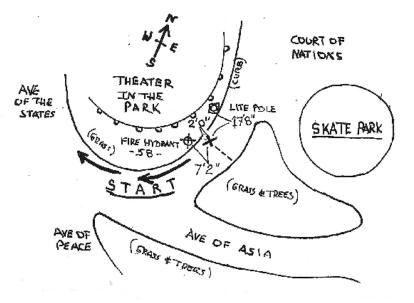
Half Marathon is run on 4 laps of the Elitefeats 5k @ Flushing Meadows Corona Park with an additional tail of 1.0975km at the start. Mile marks, painted with red paint, are located here for ease of posting during race set up on one lap of the 5k course, and are noted here as L-1, L-2, L-3 & L-4. Start: Located on the path SE of the Theater in the Park and W of the Skate Park, E of merge with Ave of States, Ave of Asia & Ave of Peace (Marked with a PK Nail & 6" white line; 2'0" E of curb, 7'2" NE of Fire Hydrant 58, & 17'8" SE of single lite pole next to the theater.) Run S, to where path meets Ave of States, Ave of Asia & Ave of Peace, bear R (NW). Run N, on the center path of Ave of the States past the theater. After crossing United Nations Ave S, bear R, onto the W path of Ave of the States. Run past the Queens Museum N, to United Nations Ave N. Turn R (E,) on United Nations Ave N. Use N path. Turn R (S), on the W path of the Court of States towards the Unisphere. Run S, along the W side of the Unisphere plaza to the W path of Court of Nations, which becomes its center W path, to the Common 5k S/F line. Begin 5k circuit. Turn L (E) on United Nations Ave S. Use center path. Pass Mile 7 (L-3 [10m after 2<sup>nd</sup> to last lite pole]). Turn L (NW) on center path of Ave of Africa. Pass Mile 4 (L-2 [1m before 3rd to last lite pole]). Bear R (N) on the E side of the Unisphere plaza. Turn R (NE) on Ave of the Americas. Pass Mile 1 (L-1 [7m after 2<sup>nd</sup> lite pole]). Use the center path. Turn R (SE), onto right path of Ave of Commerce. Turn L (E), on to Ave of Progress. Use center path. Pass Mile 11 (L-4 [8m after the NE corner of a soccer pitch on the R]). Turn R (W), on S path of Ave of Discovery. Pass Mile 8 (L-3 [17m after turn]). Turn R (N), on the Promenade of Industry to circle 2/3rds of the Fountain of the Planets. Pass Mile 5 (L-2 [1m before drain & rescue ladder on fence on L]). Pass Mile 2 (L-1[9m after 3rd lite post before the end of the promenade]). Bear right (W), on to the N side of the Hoover Promenade. Pass the Fountain of Fairs, on the L. Run through Astronaut Ct towards the Unisphere. Turn L (S), at last cut through E of the Unisphere plaza. Turn L (E), and run back towards the Fountain of the Planets, on the S side of the Eisenhower Promenade. Turn R (S), on the R side of Ave of Commerce. Pass Mile 12 (13m before the 2<sup>nd</sup> light post after Ave of Progress on the L]). Turn R (NW), on to apron and pass Mile 9 (L-3 [8m after curb on to the apron]). Turn NW on to the center path of Ave of Africa. Turn L (SW), on the center path of Ave of Asia. Pass Mile 6 (L-2 [1m after 1<sup>st</sup> lite pole after turn]). Pass Mile 3 (L-1 [5m after last median on Ave of Asia]). Run past the Skate park, Theater in the Park and the Start. Run to where Ave of Asia meets the Aves of States & Peace. Run N, on the center path of Ave of the States past the theater. After crossing United Nations Ave S, bear R, onto the W path of Ave of the States. Run past the Queens Museum N, to United Nations Ave N. Turn R (E,) on United Nations Ave N. Use N path. Turn R (S), on the W path of the Court of States towards the Unisphere. Run S, along the W side of the Unisphere plaza. Pass Mile 13 (L-4 [7m before "Bathing Prohibited" plaque on the fountain wall]). Run S, on the W path which becomes the center W path of Court of Nations. Pass Mile 10 (L-3 [4m before the Common Finish]). Run to the Common S/F line. Finish: Located S of the Unisphere, on the center W path of the Court of Nations (marked with a PK nail & 6" white line, 8' W of the east curb of the path and 24'3" E of the 2<sup>nd</sup> light post N of United Nations Ave S.)

### ELITEFEATS Half Marathon (21.0975km) Flushing Meadows Corona Park, Queens, NY

### Start & Finish Details

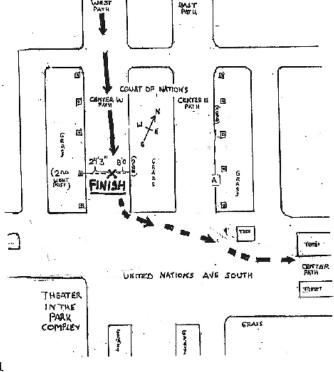
### START:

Located on the path SE of the Theater in the Park & W of the Skate Park, E of merge with Ave of States, Ave of Asia & Ave of Peace (Marked with a PK Nail & 6" white line; 2'0" <u>NE</u> of curb, 7'2" E of Fire Hydrant 58, & 17'8" S of single lite pole next to the theater.)



#### FINISH:

Located S of the Unisphere, on the center W path of the Court of Nations (marked with a PK nail & 6" white line, 8' W of the east curb of the path, 24'3" E of the 2<sup>nd</sup> light post N of United Nations Ave S.)



Measured by G. Westerfield 3/23/21 (garywesterfield@verizon.net)